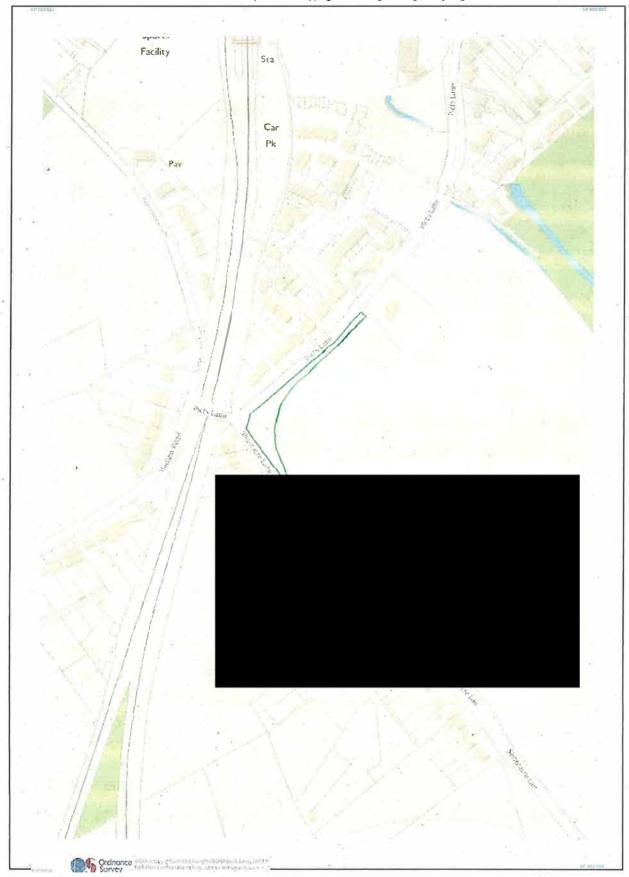
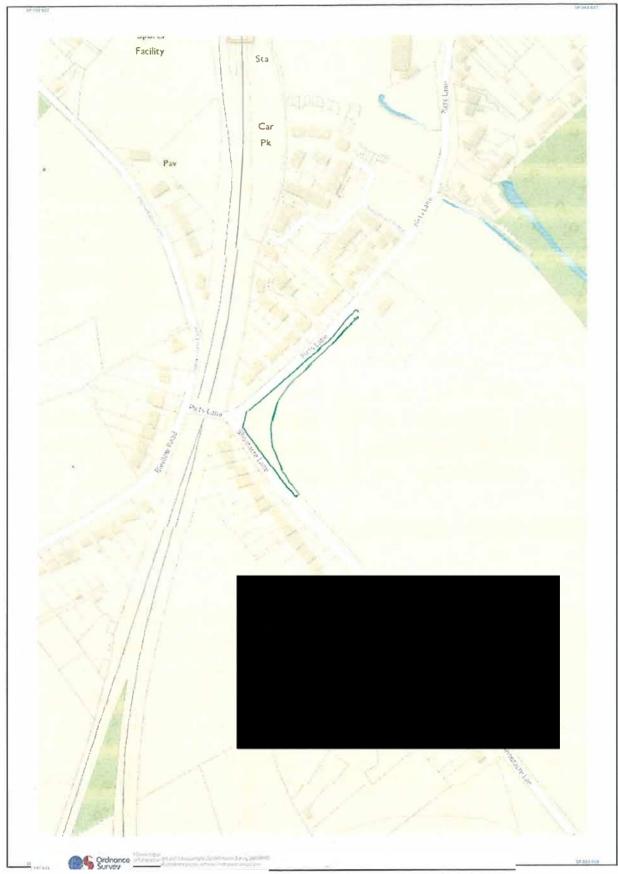
	21. Do any organisations use the land for sports and pastimes? If so please specify:
	NO.
	22. Do any seasonal activities take place on the land?
80	23. Please tick all activities that you have observed taking place on the land:
	Children playing Dog walking v. Bonfire parties v. Bicycle riding Carol singing Team Games Football Cricket Tennis People walking Fetes Meeting area Kite flying Community Events Bird Watching Picnicking Drawing & Painting v. Other:
	24. Do you know who is the owner of the land? If so, who?
	25. Are you his/her employee or tenant?
	26. Has the owner or occupier seen you on the land? If so, when and what did he/she say?
	NO .
	27. Have you ever sought permission for activities on the land? If so, from whom and when?
	×0
	28. Did anyone ever give you permission to go on the land? If yes, when and the reason?
	NO
	29. Have you ever been prevented from using the land? If yes, when and the reason?
	No
	30. Has any attempt ever been made by notice or fencing or by any other means to prevent or discourage the use being made of the land by the local inhabitants? If yes, give examples and dates:
L/	31. Have you any photographs/other evidence of use of the land by the local inhabitants? If so, are you willing to lend them for submission?
	32. If you have additional information or can supply the names and addresses of others who might be in a position to complete a questionnaire, please attach a separate statement.
	I have carried on the activities referred to in this questionnaire for £ years without anybody trying to stop me and I believe the activity should be treated by the law as having a lawful origin. I understand that the evidence form I have completed in relation to this application may become public
	knowledge and I authorise the applicant to disclose this form to anyone reasonably requiring access to this application.
	I also understand that this evidence may be presented at a non-statutory inquiry and I authorise the applicant to use this form for that purpose.
	Signed Date 9 / 7 / 2019



https://osmaps.ordnancesurvey.co.uk/51.71380,-0.84304,17

Name: Address:
Postcode: relephone: 1. Address when you used and/or knew the land to be used by the local inhabitants:
Have you marked your house name/number and signed Map A showing the land edged in green confirming that it relates to the following evidence provided by you?
3. Please confirm whether you agree with the boundaries of the locality/neighbourhood as described in the application and/or shown on the map.
4. By what name is the land on Map A known? アイビ GR ヒンル
5. Has it ever to your knowledge been known by any other name? If so, what name?
6. How many years have you known the land? From 1.789. To 2019
7. Between which years did you use it? From 1989. To 2011 then From
8. Do you consider yourself to be a local inhabitant in respect of the land?
9. During the time you have known or used the land, have you observed others using it?
10. During the time you have known or used the land has the general pattern of use changed?
11. What facilities are available within walking distance of your locality? Please tick: Sports Facilities: Neighbourhood Watch A Central Feature Local Shops Community Activities Other PUBLIC HOUSE
12. To your knowledge are there any public paths crossing the land? PEOPLE DO WALK ACYPEST
13. How do/did you gain access to the land? THE LAW IS UNFRWCAL
14. Why do/did you go to this piece of land? ・以ALト コルビ りひひ
15. How often do/did you use the land (apart from public paths)?
16. How often do/did you observe others using the land?
17. What activities do/did you take part in?
18. Does your immediate family use the land? If so, what for? WALKING
HORGE GRAZING BIKE RIMING WALKING DOG
19. Do you know of any community activities that take place or have taken place on the land? Please list them and state when and for how long they have taken place: \[\begin{align*} \b
20. Do/did you participate in any of them?

21. Do any organisations use the land for sports and pastimes? If so please specify:
DONT KNOW
22. Do any seasonal activities take place on the land? NOT TO MY KNOWEDEE
23. Please tick all activities that you have observed taking place on the land:
Children playing Dog walking Bonfire parties Bicycle riding Carol singing
Team Games Football Cricket Tennis People walking v Fetes
Meeting area Kite flying Community Events Bird Watching Picnicking
Drawing & Painting Other: HoΩSE ACTVOTES
24. Do you know who is the owner of the land? If so, who?
25. Are you his/her employee or tenant?
26. Has the owner or occupier seen you on the land? If so, when and what did he/she say?
No
27. Have you ever sought permission for activities on the land? If so, from whom and when?
No
28. Did anyone ever give you permission to go on the land? If yes, when and the reason?
N o
29. Have you ever been prevented from using the land? If yes, when and the reason?
NO
30. Has any attempt ever been made by notice or fencing or by any other means to prevent or
discourage the use being made of the land by the local inhabitants? If yes, give examples and
dates:
100
31. Have you any photographs/other evidence of use of the land by the local inhabitants? If so, are you
willing to lend them for submission?
32. If you have additional information or can supply the names and addresses of others who might be
in a position to complete a questionnaire, please attach a separate statement.
I have carried on the activities referred to in this questionnaire for 3.0 years without anybody trying
to stop me and I believe the activity should be treated by the law as having a lawful origin.
I understand that the evidence form I have completed in relation to this application may become public
knowledge and I authorise the applicant to disclose this form to anyone reasonably requiring access to this application.
I also understand that this evidence may be presented at a non-statutory inquiry and I authorise the
applicant to use this form for that purpose.
Sign _e Date 12 - 7 - 19

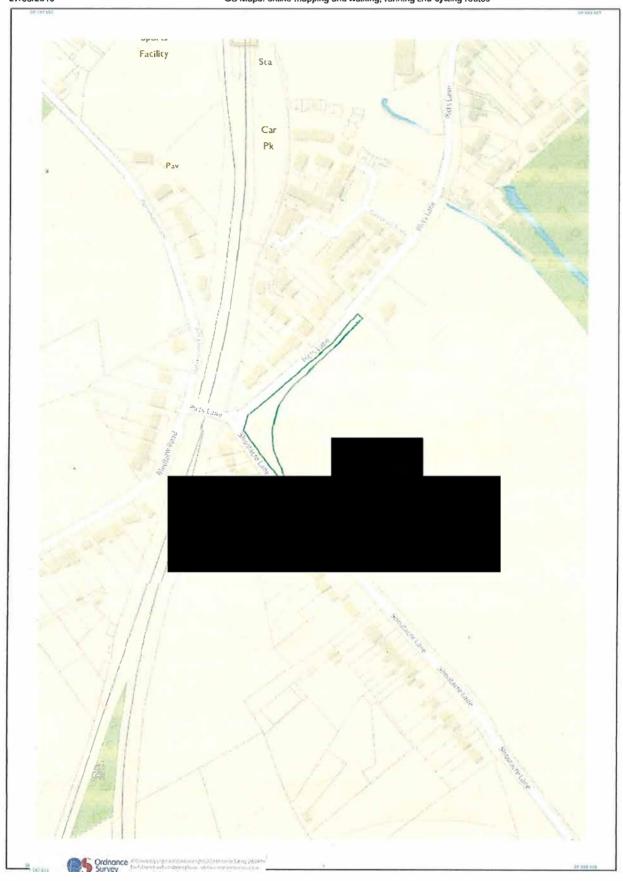


https://osmaps.ordnancesurvey.co.uk/51.71380,-0.84304,17



Name Addre
1. Address when you used and/or knew the land to be used by the local innabitants:
Have you marked your house name/number and signed Map A showing the land edged in green confirming that it relates to the following evidence provided by you?
3. Please confirm whether you agree with the boundaries of the locality/neighbourhood as described in the application and/or shown on the map.
4. By what name is the land on Map A known? The Green
5. Has it ever to your knowledge been known by any other name? If so, what name?
6. How many years have you known the land? From 1999 To 2015
7. Between which years did you use it? From 1999. To 2019 then From
8. Do you consider yourself to be a local inhabitant in respect of the land?
9. During the time you have known or used the land, have you observed others using it?
10. During the time you have known or used the land has the general pattern of use changed? No
11. What facilities are available within walking distance of your locality? Please tick: Sports Facilities .v. Neighbourhood Watch A Central Feature Local Shops Community Activities .v. Other
12. To your knowledge are there any public paths crossing the land?
13. How do/did you gain access to the land? FROM SHOOTACRE LAME
14. Why do/did you go to this piece of land? TO USALK DOGS + GOWG FOR A
15. How often do/did you use the land (apart from public paths)? ロトルン
16. How often do/did you observe others using the land? OA1149
17. What activities do/did you take part in? DOG WALKING + COING FOR A
19. Door your immediate family use the land? If so what for?
18. Does your immediate family use the land? If so, what for? ソミ - DOで いるしにいっ + らいって FOR A STROLL
19. Do you know of any community activities that take place or have taken place on the land? Please list them and state when and for how long they have taken place:
20. Da Alid va va particle state in a grave of the area?
20. Do/did you participate in any of them?

21. Do any organisations use the land for sports and pastimes? If so please specify:
22. Do any seasonal activities take place on the land?
23. Please tick all activities that you have observed taking place on the land:
Children playing Dog walking Bonfire parties Bicycle riding Carel singing Team Games Football Cricket Tennis People walking Fetes Meeting area Kite flying Community Events Bird Watching Picnicking Drawing & Painting Other:
24. Do you know who is the owner of the land? If so, who?
25. Are you his/her employee or tenant?
26. Has the owner or occupier seen you on the land? If so, when and what did he/she say?
27. Have you ever sought permission for activities on the land? If so, from whom and when?
NO
28. Did anyone ever give you permission to go on the land? If yes, when and the reason?
NO
29. Have you ever been prevented from using the land? If yes, when and the reason?
NO
30. Has any attempt ever been made by notice or fencing or by any other means to prevent or discourage the use being made of the land by the local inhabitants? If yes, give examples and dates:
31. Have you any photographs/other evidence of use of the land by the local inhabitants? If so, are you willing to lend them for submission?
32. If you have additional information or can supply the names and addresses of others who might be in a position to complete a questionnaire, please attach a separate statement.
I have carried on the activities referred to in this questionnaire for Qoveans without anybody trying to stop me and I believe the activity should be treated by the law as having a lawful origin. I understand that the evidence form I have completed in relation to this application may become public knowledge and I authorise the applicant to disclose this form to anyone reasonably requiring access to this application.
I also understand that this evidence may be presented at a non-statutory inquiry and I authorise the applicant to use this form for that purpose.
Signe, Date



https://osmaps.ordnancesurvey.co.uk/51.71380,-0.84304,17

Questionnaire re village green



I have completed the questionnaire so please let me know if you want to pick it up or for me to deliver it.

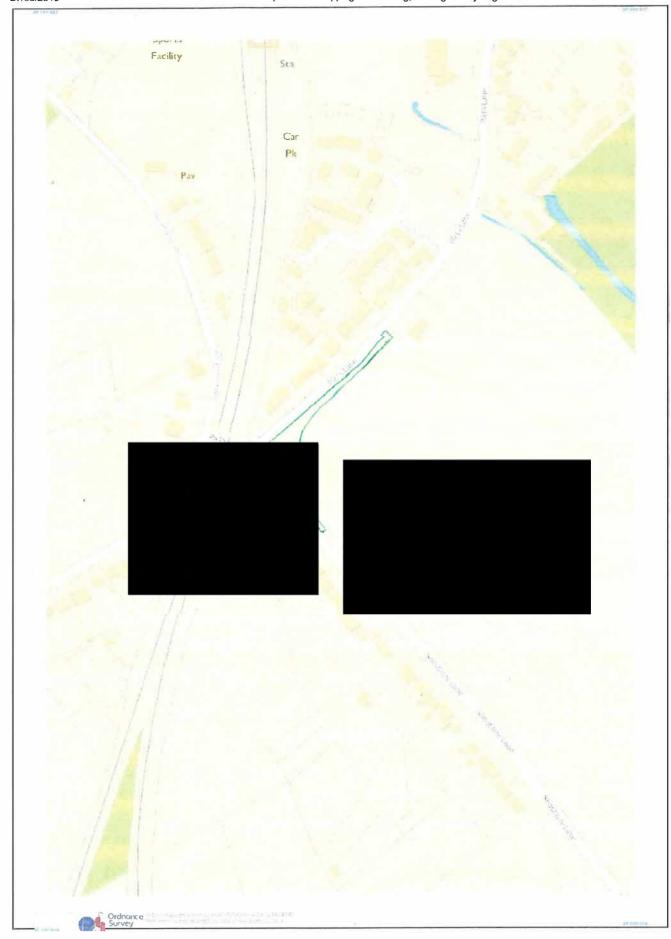
I have been here about 22 years and every day see people dog walking or just walking by themselves, cycling and using the footpath to the train station (I have done so myself). I was also on the green when a large crowd gathered to watch Sir Bradley Wiggins and fellow cyclists ride past the Shootacre Lane/Picts Lane junction during the 2014 Tour of Britain. There have also been a number of neighbours meetings on the green, some of which I have attended and quite often cyclists meet up on the green in preparation to cycle the Phoenix Trail.

The traffic is really not that bad through Princes Risborough, especially after 9 am when it then runs very smoothly. The only tail backs are caused by the pedestrian crossing opposite Marks & Spencer so why don't they build a bridge and save millions of pounds and avoid blighting our town. As I mentioned before, if all the affected households were to make a united claim for statutory compensation it could well reach in excess of 6 or 7 figures.



Postcode: 1. Address when you used and/or knew the land to be used by the local inhabitants: 2. Have you marked your house name/number and signed Map A showing the land edged in green confirming that it relates to the following evidence provided by you? YES 3. Please confirm whether you agree with the boundaries of the locality/neighbourhood as described
 Address when you used and/or knew the land to be used by the local inhabitants: Have you marked your house name/number and signed Map A showing the land edged in green confirming that it relates to the following evidence provided by you? Yes
2. Have you marked your house name/number and signed Map A showing the land edged in green confirming that it relates to the following evidence provided by you? YES
confirming that it relates to the following evidence provided by you? YES
confirming that it relates to the following evidence provided by you? YES
3. Please confirm whether you agree with the boundaries of the locality/neighbourhood as described
in the application and/or shown on the map.
4. By what name is the land on Map A known?
5. Has it ever to your knowledge been known by any other name? If so, what name?
6. How many years have you known the land? From \\\\\\\\\\\\\\\\\\\\\\\\\\\\\\\\\\\\
7. Between which years did you use it? From then From To 2019
8. Do you consider yourself to be a local inhabitant in respect of the land? Yes
9. During the time you have known or used the land, have you observed others using it? $\gamma \epsilon \zeta$
10. During the time you have known or used the land has the general pattern of use changed? $_{N_O}$
11. What facilities are available within walking distance of your locality? Please tick:
Sports Facilities Neighbourhood Watch A Central Feature Local Shops Community Activities Other Doctors, Pharmacies
12. To your knowledge are there any public paths crossing the land?
13. How do/did you gain access to the land?
14. Why do/did you go to this piece of land?
15. How often do/did you use the land (apart from public paths)? ב- ז אחפש/ש בבון
16. How often do/đid you observe others using the land?
17. What activities do/did you take part in? אסגאואל כאכני א כ
18. Does your immediate family use the land? If so, what for? ゃぃ ゅゅっし
19. Do you know of any community activities that take place or have taken place on the land? Please list them and state when and for how long they have taken place: SEE SERBARTE NOTE
20. Do/did you participate in any of them?

21. Do any organisations use the land for sports and pastimes? If so please specify:
22. Do any seasonal activities take place on the land?
23. Please tick all activities that you have observed taking place on the land:
Children playing Dog walking Bonfire parties Bicycle riding Carol singing Team Games Football Cricket Tennis People walking Fetes Meeting area Kite flying Community Events Bird Watching Picnicking Drawing & Painting Other:
24. Do you know who is the owner of the land? If so, who?
25. Are you his/her employee or tenant?
26. Has the owner or occupier seen you on the land? If so, when and what did he/she say?
27. Have you ever sought permission for activities on the land? If so, from whom and when?
28. Did anyone ever give you permission to go on the land? If yes, when and the reason?
29. Have you ever been prevented from using the land? If yes, when and the reason?
No.
30. Has any attempt ever been made by notice or fencing or by any other means to prevent or discourage the use being made of the land by the local inhabitants? If yes, give examples and dates:
31. Have you any photographs/other evidence of use of the land by the local inhabitants? If so, are you willing to lend them for submission?
32. If you have additional information or can supply the names and addresses of others who might be in a position to complete a questionnaire, please attach a separate statement.
I have carried on the activities referred to in this questionnaire for 3 years without anybody trying to stop me and I believe the activity should be treated by the law as having a lawful origin.
I understand that the evidence form I have completed in relation to this application may become public knowledge and I authorise the applicant to disclose this form to anyone reasonably requiring access to this application.
I also understand that this evidence may be presented at a non-statutory inquiry and I authorise the applicant to use this form for that purpose.
Signed Date Date



Name: Addre	
Auure	Postcode Telephone:
1.	Address when you used and/or knew the land to be used by the local inhabitants:
	AS AROVE.
2.	Have you marked your house name/number and signed Map A showing the land edged in green confirming that it relates to the following evidence provided by you?
3.	Please confirm whether you agree with the boundaries of the locality/neighbourhood as described in the application and/or shown on the map.
	By what name is the land on Map A known?
5.	Has it ever to your knowledge been known by any other name? If so, what name?
6.	How many years have you known the land? From 1917 To RESIDNT PAY.
7.	Between which years did you use it? From .1917. To then From To
8.	Do you consider yourself to be a local inhabitant in respect of the land?
9.	During the time you have known or used the land, have you observed others using it?
10.	During the time you have known or used the land has the general pattern of use changed?
11.	What facilities are available within walking distance of your locality? Please tick:
	Sports Facilities Neighbourhood Watch A Central Feature (Corvect)
	Local Shops Community Activities Other Characters Other Characters
12.	To your knowledge are there any public paths crossing the land?
13.	How do/did you gain access to the land?
ctul	Why do/did you go to this piece of land? For PARTICIPATION IN LOCAL ACTIVITIES NEW PARTICIPATION OF THE PARTICIPAT
16	How often do/did you observe others using the land? MOST MOSCENOS THROUGHOST
	What activities do/did you take part in? CHILDRENS CAMIB, DOG WALKING, CKUNG
	NICL, SNOWBALL FIGHT.
18.	Does your immediate family use the land? If so, what for? DE ITALE USED THE LAND FOR
BAOM	NSTON GAME, THE PRETIES & FICNICI, DOS WALKING & SOCIALICINA.
	Do you know of any community activities that take place or have taken place on the land? Please list them and state when and for how long they have taken place:
COM 20	MUNIT/ METINGS / SOCIAL ACTIVITIES HAVE TAKEN PLACE OVER THE LAST
20.	Do/did you participate in any of them?

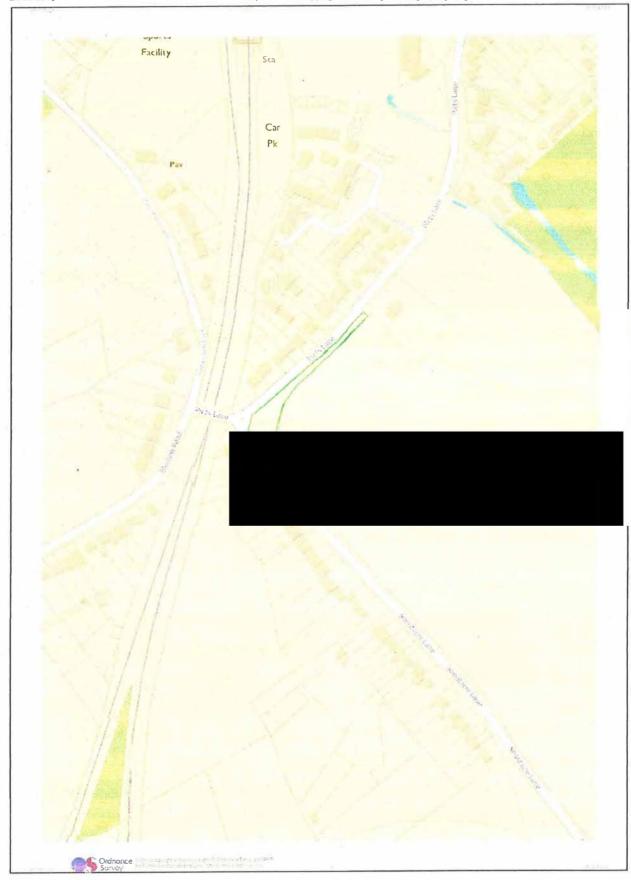
21. Do any organisations use the land for sports and pastimes? If so please specify:
unknown.
22. Do any seasonal activities take place on the land? I AM MISURE IF 'SEASONA'
23. Please tick all activities that you have observed taking place on the land:
Children playing Dog walking Bonfire parties Bicycle riding Carol singing Team Games Football Cricket Tennis People walking Fetes Meeting area Kite flying Community Events Wird Watching Picnicking Drawing & Painting Other:
24. Do you know who is the owner of the land? If so, who?
25. Are you his/her employee or tenant?
26. Has the owner or occupier seen you on the land? If so, when and what did he/she say?
No
27. Have you ever sought permission for activities on the land? If so, from whom and when?
NO AS ASSUMED THE LAND WAS PUBLICLY OWNED.
28. Did anyone ever give you permission to go on the land? If yes, when and the reason?
No
29. Have you ever been prevented from using the land? If yes, when and the reason?
No
30. Has any attempt ever been made by notice or fencing or by any other means to prevent or discourage the use being made of the land by the local inhabitants? If yes, give examples and dates:
31. Have you any photographs/other evidence of use of the land by the local inhabitants? If so, are you willing to lend them for submission? Possibly - 1 Pools Have to Really filed From Alter My Famul parts for the source of the pools Lend IF Realesse.
32. If you have additional information or can supply the names and addresses of others who might be in a position to complete a questionnaire, please attach a separate statement.
I have carried on the activities referred to in this questionnaire for 20.± years without anybody trying to stop me and I believe the activity should be treated by the law as having a lawful origin.
I understand that the evidence form I have completed in relation to this application may become public knowledge and I authorise the applicant to disclose this form to anyone reasonably requiring access to this application.
I also understand that this evidence may be presented at a non-statutory inquiry and I authorise the applicated to the form for that purpose
Signe _d Date



https://osmaps.ordnancesurvey.co.uk/51.71380,-0.84304,17

Name: Address:
Postcode
Address when you used and/or knew the land to be used by the local inhabitants:
AS ABOVE
2. Have you marked your house name/number and signed Map A showing the land edged in green confirming that it relates to the following evidence provided by you?
3. Please confirm whether you agree with the boundaries of the locality/neighbourhood as described in the application and/or shown on the map.
4. By what name is the land on Map A known?
5. Has it ever to your knowledge been known by any other name? If so, what name? N●NE KNOWN
6. How many years have you known the land? From!987 To
7. Between which years did you use it? From 2001 To 2019 them From To
8. Do you consider yourself to be a local inhabitant in respect of the land?
9. During the time you have known or used the land, have you observed others using it?
10. During the time you have known or used the land has the general pattern of use changed? RECENTLY USED FOR PARKING BY THOSE USING THE RAYLWAY STATION
11. What facilities are available within walking distance of your locality? Please tick: Sports Facilities Neighbourhood Watch A Central Feature Local Shops Community Activities Other PHOENIX TRAIL
12. To your knowledge are there any public paths crossing the land?
13. How do/did you gain access to the land?
14. Why do/did you go to this piece of land? TO WALK TO TURN, SUMMERLEXS ROAD, GIT SURGERY SWIMMING POOL
15. How often do/did you use the land (apart from public paths)? TWICE A WEEK
16. How often do/did you observe others using the land? EVERY Digy
17. What activities do/did you take part in?
COMMUNITY GATHERINGS, WALKING, BANG PROTEST, TEN ON THE
18. Does your immediate family use the land? If so, what for? /// O
19. Do you know of any community activities that take place or have taken place on the land? Please list them and state when and for how long they have taken place:
BANG PRUTEST 2016 & 2019
20. Do/did you participate in any of them?

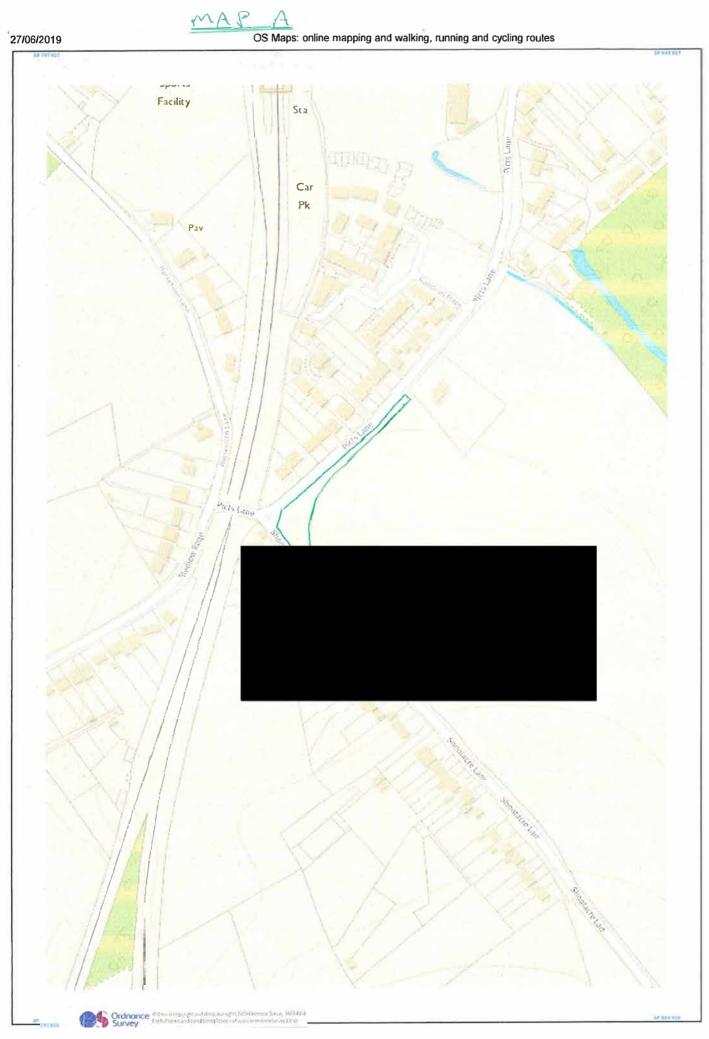
21. Do any organisations use the land for sports and pastimes? If so please specify: NOT KNOWN
22. Do any seasonal activities take place on the land? CHILDREN BUILDING SNOWHEN
23. Please tick all activities that you have observed taking place on the land:
Children playing Dog walking Bonfire parties Bicycle riding Carol singing Team Games Football Cricket Tennis People walking .v. Fetes Meeting area .v. Kite flying Community Events .v. Bird Watching Picnicking Drawing & Painting Other: RUNNERS / WALKERS
24. Do you know who is the owner of the land? If so, who? ASUME LOCAL COUNCIL
25. Are you his/her employee or tenant? NO
26. Has the owner or occupier seen you on the land? If so, when and what did he/she say?
27. Have you ever sought permission for activities on the land? If so, from whom and when? NO
28. Did anyone ever give you permission to go on the land? If yes, when and the reason? \mathcal{NO}
29. Have you ever been prevented from using the land? If yes, when and the reason?
NO
30. Has any attempt ever been made by notice or fencing or by any other means to prevent or discourage the use being made of the land by the local inhabitants? If yes, give examples and dates: MO
31. Have you any photographs/other evidence of use of the land by the local inhabitants? If so, are you willing to lend them for submission? NOT HAVE ANY PHOTOS EVIDENCE
32. If you have additional information or can supply the names and addresses of others who might be
in a position to complete a guestionnaire, please attach a separate statement.
I have carried on the activities referred to in this questionnaire for years without anybody trying to stop me and I believe the activity should be treated by the law as having a lawful origin.
I understand that the evidence form I have completed in relation to this application may become public knowledge and I authorise the applicant to disclose this form to anyone reasonably requiring access to this application.
I also understand that this evidence may be presented at a non-statutory inquiry and I authorise the applicant to use this form for that purpose.
Signed Date.



https://osmaps.ordnancesurvey.co.uk/51.71380,-0.84304,17

Name: Address
Address when you used and/or knew the land to be used by the local inhabitants:
2. Have you marked your house name/number and signed Map A showing the land edged in green confirming that it relates to the following evidence provided by you?
3. Please confirm whether you agree with the boundaries of the locality/neighbourhood as described in the application and/or shown on the map.
 4. By what name is the land on Map A known? 5. Has it ever to your knowledge been known by any other name? If so, what name?
5. Has it ever to your knowledge been known by any other name? If so, what name? ♦ ♦ ♦ ♦ ♦ ♦ ♦ ♦ ♦ ♦ ♦ ♦ ♦ ♦ ♦ ♦ ♦ ♦ ♦
6. How many years have you known the land? From To
7. Between which years did you use it? From To ユュル then From To
8. Do you consider yourself to be a local inhabitant in respect of the land? VES : Dop
9. During the time you have known or used the land, have you observed others using it?
10. During the time you have known or used the land has the general pattern of use changed?
11. What facilities are available within walking distance of your locality? Please tick: Sports Facilities Neighbourhood Watch A Central Feature Stational Local Shops Community Activities Other
12. To your knowledge are there any public paths crossing the land?
13. How do/did you gain access to the land? പ് പ് പ്രവ
14. Why \$6/did you go to this piece of land? Public pathway to Auries Ristard Station and town
15. How often كالمناف المناف 15. How often كالمناف 15. How often كالمناف 15. How often كالمناف 15. How often كالمناف المناف الم
16. How often \$6/did you observe others using the land? Perconcess Bailey.
17. What activities do/did you take part in? Dog Walking - cas parking - exercise and rese importantly take our children & construes their friends to observe nature - 18. Does your immediate family use the land? If so, what for?
18. Does your immediate family use the land? If so, what for? They died (elildren played there)
19. Do you know of any community activities that take place or have taken place on the land? Please list them and state when and for how long they have taken place: It was used as a drinking station for pl 10 k race. Also been pherographed for includishing a common work. 20. De/did you participate in any of them? My husband, sons and saveral friends took fort.
100000 10000

21. Do any organisations use the land for sports and pastimes? If so please specify:
I believe walking groups a culclists use this corner as a mostar
22. Do any seasonal activities take place on the land?
23. Please tick all activities that you have observed taking place on the land:
Children playing Dog walking Bonfire parties Bicycle riding x. Carol singing
Team Games Football Cricket Tennis People walking Fetes Meeting area Kite flying Community Events Bird Watching Picnicking
Drawing & Painting .v. Other:
24. Do you know who is the owner of the land? If so, who?
25. Are you his/her employee or tenant? Ni/A
26. Has the owner or occupier seen you on the land? If so, when and what did he/she say?
N ∕A .
27. Have you ever sought permission for activities on the land? If so, from whom and when?
n/N.
28. Did anyone ever give you permission to go on the land? If yes, when and the reason?
Always used by residents who considered it public land
29. Have you ever been prevented from using the land? If yes, when and the reason?
30. Has any attempt ever been made by notice or fencing or by any other means to prevent or discourage the use being made of the land by the local inhabitants? If yes, give examples and
dates:
31. Have you any photographs/other evidence of use of the land by the local inhabitants? If so, are you
willing to lend them for submission? If I can find there.
32. If you have additional information or can supply the names and addresses of others who might be in a position to complete a questionnaire, please attach a separate statement.
I have carried on the activities referred to in this questionnaire for years without anybody trying
to stop me and I believe the activity should be treated by the law as having a lawful origin.
I understand that the evidence form I have completed in relation to this application may become public knowledge and I authorise the applicant to disclose this form to anyone reasonably requiring access to this application.
I also understand that this evidence may be presented at a non-statutory inquiry and I authorise the applicant to use this form for that purpose.
Signe _d Date



to Whom it may concern


I would usge you to take the following into account when meeting to consider future plans

- Aisborough honges F. C. are based in Horse note.
 and this area is used a great deal.
- 11 The area behind the houses on Shootacre have are known to contain Saxon remains.



Name; Addres
Postcode:
Address when you used and/or knew the land to be used by the local inhabitants:
As above,
2. Have you marked your house name/number and signed Map A showing the land edged in green confirming that it relates to the following evidence provided by you?
Please confirm whether you agree with the boundaries of the locality/neighbourhood as described in the application and/or shown on the map. Yas
4. By what name is the land on Map A known?
5. Has it ever to your knowledge been known by any other name? If so, what name?
6. How many years have you known the land? From 1977 To 22019.
7. Between which years did you use it? 1977. To 2019 then From To
8. Do you consider yourself to be a local inhabitant in respect of the land?
9. During the time you have known or used the land, have you observed others using it?
10. During the time you have known or used the land has the general pattern of use changed?
11. What facilities are available within walking distance of your locality? Please tick:
Sports Facilities Neighbourhood Watch .!. A Central Feature Local Shops Other
12. To your knowledge are there any public paths crossing the land?
13. How do/did you gain access to the land? Via factpath.
14. Why do/did you go to this piece of land? Walking a play avea for an laven a
15. How often do/did you use the land (apart from public paths)? 16. How often do/did you observe others using the land? 16. How often do/did you observe others using the land? On a regular bacis.
17. What activities do/did you take part in? Zol4 cycle vace tour of Britain
18. Does vour immediate familier se the land? If so, what for?
19. Do you know of any community activities that take place or have taken place on the land? Please list them and state when and for how long they have taken place:
BANG protest, regular walks with children arandchildren
20. Do/did you participate in any of them?

21. Do any organisations use the land for sports and pastimes? If so please specify:
22. Do any seasonal activities take place on the land?
23. Please tick all activities that you have observed taking place on the land:
Children playing Dog walking Bonfire parties Bicycle riding Carol singing Team Games Football Cricket Tennis People walking Fetes Meeting area Kite flying Community Events Bird Watching Picnicking Drawing & Painting Other:
24. Do you know who is the owner of the land? If so, who?
25. Are you his/her employee or tenant?
26. Has the owner or occupier seen you on the land? If so, when and what did he/she say?
$\mathcal{N}_{\mathcal{O}}$
27. Have you ever sought permission for activities on the land? If so, from whom and when?
No
28. Did anyone ever give you permission to go on the land? If yes, when and the reason?
K₀.
29. Have you ever been prevented from using the land? If yes, when and the reason?
No-
30. Has any attempt ever been made by notice or fencing or by any other means to prevent or discourage the use being made of the land by the local inhabitants? If yes, give examples and dates:
31. Have you any photographs/other evidence of use of the land by the local inhabitants? If so, are you willing to lend them for submission?
32. If you have additional information or can supply the names and addresses of others who might be in a position to complete a questionnaire, please attach a separate statement.
I have carried on the activities referred to in this questionnaire for £.Z. years without anybody trying to stop me and I believe the activity should be treated by the law as having a lawful origin.
I understand that the evidence form I have completed in relation to this application may become public knowledge and I authorise the applicant to disclose this form to anyone reasonably requiring access to this application.
I also understand that this evidence may be presented at a non-statutory inquiry and I authorise the applicant to use this form for that purpose.
Signe, Date



https://osmaps.ordnancesurvey.co.uk/51.71380,-0.84304,17

Transport • Economy • Environment

Buckinghamshire County Council

Floor 7, County Hall, Walton Street Aylesbury, Buckinghamshire HP20 1UA

Martin Dickman **Director Environment Services**

Telephone 0845 3708090 www.buckscc.gov.uk

Our Ref: Shootacre Lane

24 September 2019

Wycombe District Council (by email)

Dear Sirs,

I write on behalf of Buckinghamshire County Council which has received an application under section 15(1) of the Commons Act 2006 to register land at Shootacre Lane and Picts Lane in Princes Risborough as a town or village green. I enclose a map of the relevant land.

Due to an amendment of the legislation on greens registration under the Commons Act 2006 by the Growth and Infrastructure Act 2013, the right to apply for the registration of a green is excluded if any one of a number of prescribed planning-related events ("trigger events") has occurred in relation to the land. The right to apply becomes exercisable again only if a corresponding terminating event has occurred in relation to that land.

The trigger and terminating events are set out in Schedule 1A to the 2006 Act (as inserted by Schedule 4 to the 2013 Act). A copy can be read here: www.legislation.gov.uk/ukpga/2013/27/schedule/4/enacted. The list of trigger and terminating events was extended by the Commons (Town and Village Greens) (Trigger and Terminating Events) Order 2014. A copy can be read here: www.legislation.gov.uk/uksi/2014/257/contents/made.

Please could you read through the trigger and terminating events and tick one of the three boxes below which describes the situation and set out in detail any relevant information in the box further below, and return the completed form and any relevant maps to me at the postal or email address above.

If a relevant trigger event and/or corresponding terminating event has occurred, please clearly mark on the map provided (or your own), the extent of the land on which the event took place. Where more than one trigger event has occurred, please confirm whether a corresponding terminating event has occurred in respect of each trigger event. Please note that where a trigger event or terminating event occurred prior 25 April 2013, it is still considered a valid event. For example, if a local plan (i.e. a development plan document) adopted in 2008 identifies the land in question for development, then that is a valid trigger event. In cases where a trigger event has occurred in relation to part, but not all, of the land, the first and second boxes should be ticked and the detail explained in the box. The map should clearly indicate the areas which are and are not subject to the trigger event.

Your answer will determine whether or not my authority can accept an application for registration of a green. This decision could be the subject of legal action, so I must stress the need for you to be certain about the information included in your return.



A copy of this letter has also been sent to The Planning Inspectorate and the planning department at Buckinghamshire County Council. Please notify me if you aware that any other authority has responsibility for development control or plan-making functions in respect of the land to which this application relates.

Could you please reply to the address above by Tuesday 8th October 2019

I confirm that no trigger or terminating event has occurred on the land	
I confirm that <u>a trigger event has occurred, but no corresponding terminating event has occurred</u> on the land	
I confirm that a trigger event has occurred but a corresponding terminating event has also occurred on the land	
Further information (Please use this box to explain the type and date of the terminating events.)	ne trigger or
Details of officer completing this form	
Name:	
Address:	
Email:	
Phone:	

Yours Sincerely





Miss Alex Lempkowski Definitive Map Officer <u>alempkowski@buckscc.gov.uk</u> 01296 387746

Transport • Economy • Environment

Buckinghamshire County Council

Martin Dickman

Director Environment Services

Floor 7, County Hall, Walton Street Aylesbury, Buckinghamshire HP20 1UA

> Telephone 0845 3708090 www.buckscc.gov.uk

Our Ref: Shootacre Lane

24 September 2019

The Planning Inspectorate Customer Support Team Room 3/13 Kite Wing Temple Quay House 2 The Square Temple Quay Bristol BS1 6PN (by email)

Dear Sirs,

I write on behalf of Buckinghamshire County Council which has received an application under section 15(1) of the Commons Act 2006 to register land at Shootacre Lane and Picts Lane in Princes Risborough as a town or village green. I enclose a map of the relevant land.

Due to an amendment of the legislation on greens registration under the Commons Act 2006 by the Growth and Infrastructure Act 2013, the right to apply for the registration of a green is excluded if any one of a number of prescribed planning-related events ("trigger events") has occurred in relation to the land. The right to apply becomes exercisable again only if a corresponding terminating event has occurred in relation to that land.

The trigger and terminating events are set out in Schedule 1A to the 2006 Act (as inserted by Schedule 4 to the 2013 Act). A copy can be read here: www.legislation.gov.uk/ukpga/2013/27/schedule/4/enacted. The list of trigger and terminating events was extended by the Commons (Town and Village Greens) (Trigger and Terminating Events) Order 2014. A copy can be read here: www.legislation.gov.uk/uksi/2014/257/contents/made.

Please could you read through the trigger and terminating events and tick one of the three boxes below which describes the situation and set out in detail any relevant information in the box further below, and return the completed form and any relevant maps to me at the postal or email address above.

If a relevant trigger event and/or corresponding terminating event has occurred, please clearly mark on the map provided (or your own), the extent of the land on which the event took place. Where more than one trigger event has occurred, please confirm whether a corresponding terminating event has occurred in respect of each trigger event. Please note that where a trigger event or terminating event occurred prior 25 April 2013, it is still considered a valid event. For example, if a local plan (i.e. a development plan document) adopted in 2008 identifies the land in question for development, then that is a



valid trigger event. In cases where a trigger event has occurred in relation to part, but not all, of the land, the first and second boxes should be ticked and the detail explained in the box. The map should clearly indicate the areas which are and are not subject to the trigger event.

Your answer will determine whether or not my authority can accept an application for registration of a green. This decision could be the subject of legal action, so I must stress the need for you to be certain about the information included in your return.

A copy of this letter has also been sent to Wycombe District Council and the planning department at Buckinghamshire County Council. Please notify me if you aware that any other authority has responsibility for development control or plan-making functions in respect of the land to which this application relates.

Could you please reply to the address above by Tuesday 8th October 2019

I confirm that no trigger or terminating event has occurred on the land	V
I confirm that a trigger event has occurred, but no corresponding terminating event has occurred on the land	
I confirm that a trigger event has occurred but a corresponding terminating event has also occurred on the land	
Further information (Please use this box to explain the type and date of the terminating events.)	ne trigger or

Details of officer completing this form

Name: MARK BAKER

Address: The Costomer Services Team, THE PLANNING INSPECTORATE,

TEMPLE QUAY HOUSE, 2 THE SOURCE, TEMPLE QUAY, BY GON

Email: Knavines & planning inspects rate, gokuk

Phone: 0303 444 5000.



Environmental Services

Buckinghamshire County Council

Transport Economy Environment

6th Floor, County Hall Walton Street, Aylesbury, Buckinghamshire, HP20 1UY

> Telephone 01296 395000 www.buckscc.gov.uk

Service Director Martin Dickman

Definitive Map 7th Floor County Hall Walton Street, Aylesbury, Buckinghamshire, HP20 1UY

7th October 2019

Dear Miss Lempkowski,

Village Green Trigger Event - Shootacre Lane

BCC Planning Development Management has reviewed the information provided as part of the consultation letter (ref. Shootacre Lane) on 24th September 2019. This includes Map 1 (dated 27.06.2019) where the land subject to the application is outlined in green.

We have also considered the trigger and terminating events for registration of land as a Village Green under Section 15(1) of the Commons Act 2006 as set out in Schedule 1A to the 2006 Act (as inserted by Schedule 4 to the 2013 Act and extended by the Commons (Town and Village Greens) (Trigger and Terminating Events) Order 2014).

As the authority responsible for planning applications that relate to minerals and waste sites, as well as for County Council's own development we consider we are only able to comment conclusively on Trigger event 1 and 2 only in relation to these above application types.

I confirm that no trigger or terminating event has occurred on the land	Yes, subject to the above caveat
I confirm that a trigger event has occurred, but no corresponding terminating event has occurred on the land	n/a
I confirm that a trigger event has occurred but a corresponding terminating event has also occurred on the land	n/a
Further information (Please use this box to explain the type and	date of the trigger

or terminating events.)

We have no records of planning applications on the land outlined in green on the submitted plan for minerals, waste or the county council's own development.

We do note that policy PR3 of the adopted Wycombe District Local Plan (Princes Risborough Area of Comprehensive Development including Relief Road) as illustrated in figure 24 of that document appears to include the land shown outlined in green on the submitted plan. We consider this may constitute Trigger event 4, but recommend you confirm whether this is the case, and whether any terminating events have occurred, with the District Planning Policy Team.

For your information the Wycombe District Local Plan is available to view at: https://www.wycombe.gov.uk/pages/Planning-and-building-control/Adopted-Wycombe-planning-policy-and-guidance/Wycombe-Local-Plan.aspx



Details of officer completing this form

Name: Catherine Kelham

Address: Buckinghamshire County Council, County Hall, Walton Street, Aylesbury, Bucks

HP20 1UA

Email: dcplanning@buckscc.gov.uk

Phone: 01296 383809

If you have any query or wish to discuss matters further please do not hesitate to contact me at the below email.

Yours sincerely

Catherine Kelham

Planning Officer

Planning Development Management

Transport Economy Environment

Enquiries to: Charles Power

Email: charles.power@wycombe.gov.uk

Direct line: 01494 421513 Our ref: CDP/19/07344/CONSA Your ref: ALEX LEMPKOWSKI

Date: 17.10.2019



Buckinghamshire County Council County Hall Walton Street Aylesbury HP20 1UA

Dear Sir/Madam

At:

Proposal: Consultation on application for a Town or Village Green under Section

15(1) of the Commons Act 2006 for Shootacre Lane and Picts Lane Shootacre Lane & Picts Lane Princes Risborough Buckinghamshire

By: Buckinghamshire County Council

Thank you for consultation on the above which we received on 24.09.2019.

I would advise you that the Council wishes to object for the following reasons:

- Based on the information provided it is not clear if the road realignment of Shootacre Lane which has taken place pursuant to the Section 278 agreement on planning application 06/05177/FUL has been taken into account on the submitted plan for the proposed Village Green. If the plan takes the realignment into account then there are no other trigger or terminating events on the land.
- If this registration request were successful it could prevent an improvement to the Picts Lane Shootacre Lane junction as set out within the delivery plan for the expansion of Princes Risborough and for which funds have been agreed by Homes England. Given the phasing and viability challenges this would risk undermining the phased delivery of the Princes Risborough relief road and the delivery of community infrastructure necessary for the expansion area as set out in Local Plan Policy PR3 Princes Risborough Area of Comprehensive Development including Relief Road.

Yours faithfully

Penelope Tollitt

PENELOPE TOLLITT
Head of Planning and Sustainability
For and on behalf of the Council

Planning and Sustainability - Penelope Tollitt, Head of Service

Wycombe District Council, Queen Victoria Road, High Wycombe, Bucks HP11 1BB Tel: 01494 461000 DX 4411 High Wycombe -1 www.wycombe.gov.uk Twitter: @wycombedc

Transport • Economy • Environment

Buckinghamshire County Council

Rob Smith

Director Growth, Strategy & Highway

County Hall, Walton Street Aylesbury, Buckinghamshire HP20 1UA

Miss Arnoldis Nyamande strat planning@buckscc.gov.uk

Telephone 01296 385000 www.buckscc.gov.uk

21st October 2019

Miss Alex Lemkowski Definitive Map Team Buckinghamshire County Council Walton Street, Aylesbury HP20 1UA

Submitted by email:

alempkoqaki@buckscc.gov.uk

Re: Shootacre Lane

Dear Miss Lempkowski,

Thank you for consulting the Strategic Planning and Infrastructure team. I apologise for not responding using your preferred method: our response did not fit in the provided box. I am unable to confirm whether a triggering or terminating event has or has not occurred on this piece of land. However, I have conducted some research into the matter to help you determine whether your authority can accept this application and our findings are as follows.

Buckinghamshire County Council (BCC) does not own the land in question, but this land was dedicated for road improvements in 1946 by Mr Goodearl of 'Treswell', Picts Road, Princess Risborough. The land therefore has highways rights/maintenance attached to it.

Secondly there are plans in the Princes Risborough Town Plan to expand the town, which include building a relief road and widening the road: Shootacre Lane is one of the focus areas for this growth in Princes Risborough and Wycombe District Council can advise on this further. It is therefore likely that BCC as the highways authority may need to reserve the right to access the ditches on the boundary of the land if they take highway drainage. It's possible that the land was secured for some future improvement project to the junction. There are gullies along Shootacre Lane which connect to a ditch that runs along the back of this verge, parallel with the field; maintenance access will be required to the ditch going forward.

I would therefore advise that it would be against the interests of the council to approve this application.

Yours sincerely, Arnoldis Nyamande



Lempkowski, Alex

From: Charles Power [mailto:Charles.Power@wycombe.gov.uk]

Sent: 28 October 2019 13:36

To: Lempkowski, Alex

Subject: RE: Village Green Application

Based on that I can confirm there are no Trigger Events on the land and therefore no Terminating Events either

Regards

Charles Power

Development Management Team Leader Planning & Sustainability

From: Lempkowski, Alex [mailto:alempkowski@buckscc.gov.uk]

Sent: 28 October 2019 13:19

To: Charles Power < Charles.Power@wycombe.gov.uk>

Subject: RE: Village Green Application

Hi Charles,

Please see attached for a more detailed plan.

Many Thanks

Alex Lempkowski

Definitive Map Officer

Transport • Economy • Environment

Direct: 01296 387746

Email: alempkowski@buckscc.gov.uk

Buckinghamshire County Council, County Hall, Walton Street, Aylesbury, HP20 1UA

Visit our Website: www.buckscc.gov.uk

Privacy Notice

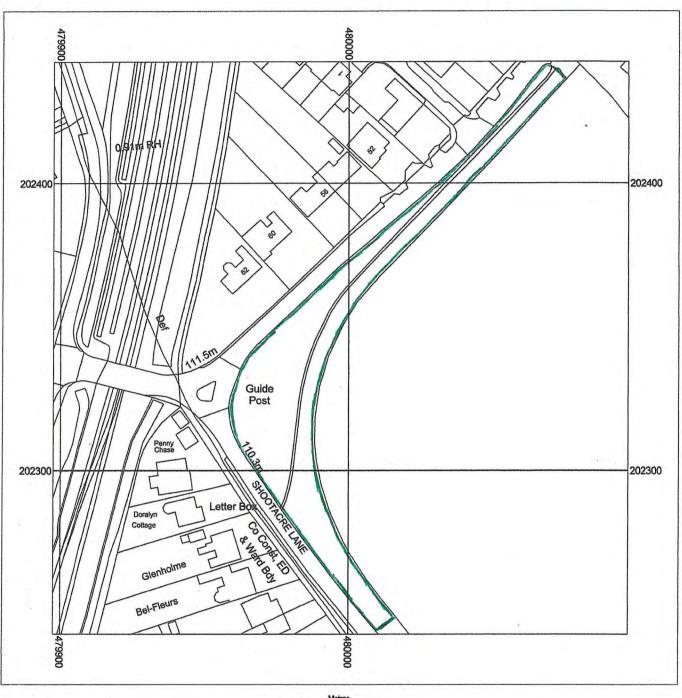
Please refer to the County Council's Privacy Policy https://www.buckscc.gov.uk/services/council-and-democracy/privacy-policy/.

You may also contact the County Council's Data Protection Officer by emailing

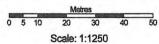
<u>DataProtection@buckscc.gov.uk</u> who can provide you with a copy of the privacy policy.



OS Plan B&W









Supplied by: License number: Produced: Serial number: National Map Centre 100031961 25/10/2019 2170469 Village Green Picts Lane Princes Risborough HP27 9DX

Plot centre co-ordinates: Download file: Project name: 479997,202343 ENelson 62 PictsLn .zij ENelson_62_PictsLn_ Contact: Charles Power DDI No. 01494 421513

App No: 19/07344/CONSA App Type: Consultation from Statutory

Authorities

Application for: Consultation on application for a Town or Village Green under Section

15(1) of the Commons Act 2006 for Shootacre Lane and Picts Lane

At Shootacre Lane & Picts Lane Princes Risborough Buckinghamshire

Date Received: 24/09/19 Applicant: Buckinghamshire County Council

Target date for

Decision

22/10/19

1. The Application

- 1.1. This is an initial consultation by Buckinghamshire County Council to determine whether there have been any trigger or terminating events on the land subject to a Village Green registration request.
- 1.2. The land is a grassed highway verge on and near the junction of Picts Lane and Shootacre Lane Princes Risborough.
- 1.3. The Local Planning Authority is required to identify if the site has been subject to any trigger or terminating events as set out in Schedule 1A of 2006 Commons Act (as inserted by Schedule 4 to the 2013 Growth and Infrastructure Act).

2. Relevant Planning History

2.1. 06/05177/FUL - Erection of 1 pair of 3 bed semi-detached, 1 pair of 4 bed semi-detached and 1x 4 bed detached dwellings, 6 x 2 bed & 2 x 1 bed flats in two blocks, creation of new access & alteration to highway layout with associated landscaping and car parking on Land To Rear Of 46 To 52 Picts Lane Princes Risborough – application refused – appeal allowed - implemented

3. <u>Issues and Policy considerations</u>

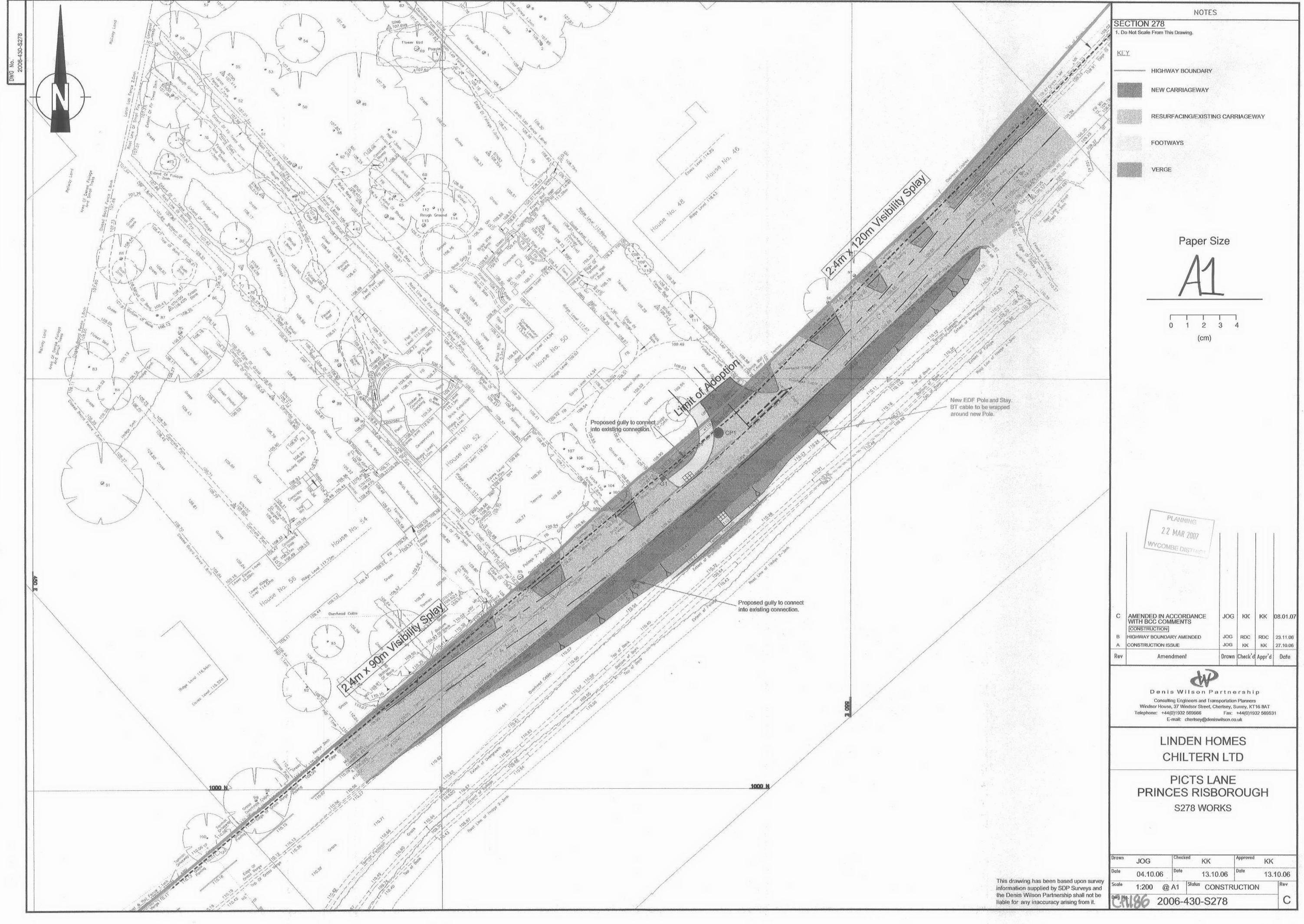
- 3.1. The above planning application was subject to a S278 agreement which moved the line of the road. It is unclear from the plan provided with the application as to whether this re-alignment has been taken into consideration and whether part of the application forms part of the realigned roadway. If it does this would potentially be a trigger although the road has been moved and all works would appear to have been completed.
- 3.2. There are no specific policies, specific site allocations or emerging Neighbourhood Plan documents which would result in a trigger.

COMMAJ

- 3.3. The expansion of Princes Risborough by around 2500 homes forms part of the adopted Local Plan policy framework. Policy PR3 Princess Risborough Area of Comprehensive Development Including Relief Road sets out that as part of the planned expansion of the town a new relief road as a complete alternative to the existing A4010 shall be provided by the development.
- 3.4. Policy PR17 –Princes Risborough Delivery of Infrastructure sets out how the infrastructure is to be delivered and phased. It states that the development will be assessed against the Council's capacity and delivery plans for the area.
- 3.5. The Council published the capacity and delivery plans within the Princes Risborough Expansion Supplementary Planning Document (PRESPD) (Consultation Draft) for public consultation in June 2019. Further work and consideration of responses is being undertaken prior to adoption of the PRESPD.
- 3.6. There is a reference within the PRESPD to the land that is the subject of this application. This indicates that it will be necessary to phase the delivery of the relief road as the development progresses to avoid unacceptable impacts on the highway network whilst ensuring that the development remains viable. (The development has qualified for Housing Infrastructure Funds (HIF) as it is considered to be marginally viable.
- 3.7. The delivery plan sets out a phasing that demonstrates how this can be done. It includes a section of road between Picts Lane and A4010 known as the Culverton Link' (shown on Figure 4 of the Indicative Phasing Plan in the PRESPD) that is to be provided early in the third phase of delivery, (anticipated by construction of 1396 homes).
- 3.8. Prior to the completion of the Culverton link it is proposed to access the expansion area from the south via Picts Lane and Shootacre Lane. An improvement to the horizontal alignment of the Picts Lane/Shootacre Lane junction has been proposed as part of phase one of the relief road in order to accommodate the expected additional vehicular movements, including, potentially some construction traffic, before the Culverton Link is completed.
- 3.9. £12m HIF has been secured from Homes England to progress phase one of the relief road. The business case put forward to Homes England for the funding included within its scope an improvement to the Picts Lane/Shootacre Lane junction.
- 3.10 Work on the design and planning application for phase one of the relief road is underway, led by Balfour Beatty under contract to BCC and this junction improvement is being considered as part of that process. The improvement would require some or all of the land subject to this registration request
- 3.11 If this registration request were successful it could well prevent an improvement to this junction as set out within the delivery plan and for which funds have been agreed by Homes England. Given the phasing and viability challenges this would risk undermining the phased delivery of the relief road and the delivery of community infrastructure necessary for the expansion area.

Recommendation: Objection

COMMAJ



Lempkowski, Alex

From: Beeks, Richard

Sent: 22 November 2019 13:08

To: Lempkowski, Alex; Winkels, Suzanne

Cc: Tomlinson, Joshua

Subject: RE: Village Green Application - Trigger Event Letter

Attachments: Village Green Trigger Event Letter - Shootacre Lane BCC - 20199824 signed.pdf

Follow Up Flag: Follow up Flag Status: Flagged

Hi Alex

Apologies for the delay. Please see attached. As previously mentioned – the application is not regarded as a trigger, but WDC objects to the application, as it could impact on the potential scheme. As such BCC aligns with WDC's objection (WDC being the current planning authority taking this project through).

Kind Regards

Richard

From: Lempkowski, Alex

Sent: 24 September 2019 15:44 **To:** Winkels, Suzanne; Beeks, Richard

Subject: Village Green Application - Trigger Event Letter

Hi Both,

Please see attached for a copy of the Letter and Map relating to a Village Green application that we have received.

If you could please return the attached to me by 8th October 2019, that would be great.

Many Thanks

Alex Lempkowski

Definitive Map Officer

Transport • Economy • Environment

Direct: 01296 387746

Email: alempkowski@buckscc.gov.uk

Buckinghamshire County Council, County Hall, Walton Street, Aylesbury, HP20 1UA

Visit our Website: www.buckscc.gov.uk

Privacy Notice

Please refer to the County Council's Privacy Policy https://www.buckscc.gov.uk/services/council-and-democracy/privacy-policy/.

You may also contact the County Council's Data Protection Officer by emailing

<u>DataProtection@buckscc.gov.uk</u> who can provide you with a copy of the privacy policy.

Transport • Economy • Environment

Buckinghamshire County Council

Floor 7, County Hall, Walton Street Aylesbury, Buckinghamshire HP20 1UA

Martin Dickman

Director Environment Services

Telephone 0845 3708090 www.buckscc.gov.uk

Our Ref: Shootacre Lane

24 September 2019

Planning Department Buckinghamshire County Council (by email)

Dear Sirs,

I write on behalf of Buckinghamshire County Council which has received an application under section 15(1) of the Commons Act 2006 to register land at Shootacre Lane and Picts Lane in Princes Risborough as a town or village green. I enclose a map of the relevant land.

Due to an amendment of the legislation on greens registration under the Commons Act 2006 by the Growth and Infrastructure Act 2013, the right to apply for the registration of a green is excluded if any one of a number of prescribed planning-related events ("trigger events") has occurred in relation to the land. The right to apply becomes exercisable again only if a corresponding terminating event has occurred in relation to that land.

The trigger and terminating events are set out in Schedule 1A to the 2006 Act (as inserted by Schedule 4 to the 2013 Act). A copy can be read here: www.legislation.gov.uk/ukpga/2013/27/schedule/4/enacted. The list of trigger and terminating events was extended by the Commons (Town and Village Greens) (Trigger and Terminating Events) Order 2014. A copy can be read here: www.legislation.gov.uk/uksi/2014/257/contents/made.

Please could you read through the trigger and terminating events and tick one of the three boxes below which describes the situation and set out in detail any relevant information in the box further below, and return the completed form and any relevant maps to me at the postal or email address above.

If a relevant trigger event and/or corresponding terminating event has occurred, please clearly mark on the map provided (or your own), the extent of the land on which the event took place. Where more than one trigger event has occurred, please confirm whether a corresponding terminating event has occurred in respect of each trigger event. Please note that where a trigger event or terminating event occurred prior 25 April 2013, it is still considered a valid event. For example, if a local plan (i.e. a development plan document) adopted in 2008 identifies the land in question for development, then that is a valid trigger event. In cases where a trigger event has occurred in relation to part, but not all, of the land, the first and second boxes should be ticked and the detail explained in the box. The map should clearly indicate the areas which are and are not subject to the trigger event.



Your answer will determine whether or not my authority can accept an application for registration of a green. This decision could be the subject of legal action, so I must stress the need for you to be certain about the information included in your return.

A copy of this letter has also been sent to The Planning Inspectorate and Wycombe District Council. Please notify me if you aware that any other authority has responsibility for development control or plan-making functions in respect of the land to which this application relates.

Could you please reply to the address above by Tuesday 8th October 2019

I confirm that no trigger or terminating event has occurred on the land	
I confirm that <u>a trigger event has occurred</u> , <u>but no corresponding terminating</u> <u>event has occurred</u> on the land	
I confirm that <u>a trigger event has occurred but a corresponding terminating event has also occurred</u> on the land	
Further information (Please use this box to explain the type and date of the trigger or terminating events.)	
WDC abject to proposed, but not a trigger event	
· Application may affect on PRSPL scheme #	
Details of officer completing this form	
Name: RICHARD BEEKS	
Address: NEW COUNTY OFFICES, AYLESBURY, BUCKS H	PZO IUY
Email: rbceks@buckscc.gov.uk	
Phone:	

Yours Sincerely



Transport • Economy • Environment

Buckinghamshire County Council

Martin Dickman

Director Environment Services

Floor 7, County Hall, Walton Street Aylesbury, Buckinghamshire HP20 1UA

Telephone 0845 3708090 www.buckscc.gov.uk

Our Ref: VG33

Date: 4 December 2019

Mr S M. Bailey-Kennedy

Dear Mr S M. Bailey-Kennedy

APPLICATION TO REGISTER LAND AS TOWN OR VILLAGE GREEN LAND KNOWN AS THE GREEN, SHOOTACRE LANE, PRINCES RISBOROUGH

I write to confirm that your right to apply for the registration of land at The Green, Shootacre Lane, Princes Risborough as Town or Village Green is not excluded set out in Schedule 1A to the Commons Act 2006 by the Growth and Infrastructure Act 2013. I can now officially acknowledge receipt of your application; your application number is 138.

The County Council is required to advertise the application in the local newspaper and on site. If any objections were then received, we would supply you with copies and you would have the opportunity of answering them. We would then reconsider the application in the light of the correspondence.

A report will be presented to the County Council's Rights of Way Committee, who will decide whether to accept or reject the application.

I shall keep you informed

Yours sincerely

A. Lempkousk!

Miss Alex Lempkowski Definitive Map Officer 01296 387746 alempkowski@buckscc.gov.uk



Lempkowski, Alex

From: Lempkowski, Alex Sent: 16 December 2019 13:27 To: Evans, Patricia (WDC)

Cc: Fox, Phillip; Caprio, Jenny (WDC)

Subject: RE: Princes Risborough - Village Green Application - Trigger Event Letter

Hi Trish,

Thanks for getting back to me.

Are you able to tell me which Trigger Event has occurred? Please see link below for the list of Trigger events

http://www.legislation.gov.uk/ukpga/2013/27/schedule/4/enacted

Many Thanks

Alex Lempkowski

Definitive Map Officer

Transport • Economy • Environment

Direct: 01296 387746

Email: alempkowski@buckscc.gov.uk

Buckinghamshire County Council, County Hall, Walton Street, Aylesbury, HP20 1UA

Visit our Website: www.buckscc.gov.uk

Privacy Notice

Please refer to the County Council's Privacy Policy https://www.buckscc.gov.uk/services/council-and-democracy/privacy-policy/.

You may also contact the County Council's Data Protection Officer by emailing DataProtection@buckscc.gov.uk who can provide you with a copy of the privacy policy.

From: Patricia Evans [mailto:Patricia.Evans@wycombe.gov.uk]

Sent: 11 December 2019 15:30

To: Lempkowski, Alex Cc: Caprio, Jenny (WDC)

Subject: RE: Princes Risborough - Village Green Application - Trigger Event Letter

Dear Alex,

I have reviewed the correspondence pertaining to this matter which has reached sight of Legal services and note that it is evident that both the Highways Authority and the LPA WBC consider that there has been a "trigger event" in relation to the Village Green application site.

The evidence on site would also support the assertion that the land is Highway and whilst I have not been consulted on the application in terms of the matters required to be proven by the applicants, that evidence alone would suggest that they could not establish a claim "as of right".

The legal framework for such applications sets out clear responsibilities in dealing with a village green application and the very first requirement is to establish whether the applicants have a "right" to make an application at all. The Localism Act 2013 inserted new sections into the Commons Registration Act 2006 and in particular in relation to this issue s 15(c) Schedule 1 which excludes the right to apply under s15 (1) of the Act when a trigger event has occurred in relation to that land. Since there are no powers of investigation for the Registration Authority the burden of proof is on the applicant and the Registration Authority are obliged to consult the Planning inspectorate and the Local Planning Authority(s) and ascertain whether they consider there is a trigger event and indeed the guidance accompanying the Act makes clear that the Registration Authority cannot judge this issue without the respective responses. To aid this process the government have included in the guidance a Template letter is annexed for Registration Authorities to use and incorporates the 2013 and subsequent amendments.

The Court of Appeal have also handed down a significant judgement in relation to the scope of trigger events listed in the Act and quite clearly the PREA will be of considerable importance in respect of determining the presence of a trigger event and it is right and proper that the LPA (WDC) consider the issue fully and establish their reasoning in the response to the Registration Authority as this itself will trigger the challenge period and any such challenge will be directed at the Registration Authority. The Registration Authority are entitled therefore to rely on the basis upon which a trigger event has been identified and cannot make a decision on the question of validity of the application without this information. There is no discretion for the Registration Authority to determine validity as all the specific requirements are set down in the law.

The ability of the Registration Authority to "accept" an application for registration of a village green is therefore set down in statute and it appears to me that in the circumstances as known to me you are precluded from accepting the application as valid as firstly, you have not established the existence formally through responses from the LPA of a trigger event and secondly, you are fully aware that there is expected to be a response in the affirmative so that you could not register the application as a valid application.

Your email below suggests that you have "accepted the application" and in doing so acknowledge "validity" and with it the "right" to apply, neither of which can occur under s15(c) if there is a trigger event which you are on notice is the position. In such circumstances the acceptance is at best premature as you do not have the response from the LPA and at worst unlawful and to remedy this situation the application must be acknowledged as received but not "accepted" and if you have purported to "accept " the application as being valid you will need to withdraw this and rectify the error immediately.

I am not in possession of the form of "acceptance" you have exercised however if it was by letter you will need to write again and notify the recipients that an error has occurred and that the Registration Authority is yet to receive the LPAs position on the existence of a trigger event which will extinguish any right to make an application.

Please provide copies of any relevant correspondence in relation to the purported "acceptance" and follow up communication to enable WDC to consider its position in relation to the existence of a trigger event and confirm that you have reversed by withdrawing the notification (if that's what it is) of acceptance as a valid application.

Kind regards Trish

Planning Lawyer
Democratic, Legal & Policy Services

Wycombe District Council Queen Victoria Road High Wycombe Buckinghamshire HP11 1BB

BUCKINGHAMSHIRE COUNCIL

The Council has made Buckinghamshire Council (Lower Road, Hardwick in the Parish of Hardwick CP) (Temporary Prohibition of Through Traffic) Order, 2021 which will temporarily prohibit any vehicle from proceeding, except for access, in Lower Road for approximately 34m. Alternative route: The Green, Lower Road and vice versa. The closure is required whilst Openreach pole replacement works take place commencing on 21 September 2021 between 08:00 and 18:00. Road will be closed between 08:00-18:00 each day, carriageway open at all other times. The proposed Order will come into operation on 21 September 2021, as signed, with maximum 18 months duration. Dated 15 September 2021

The Council has made Buckinghamshire Council (High Street, Burcott in the Parish of Wing CP) (Temporary Prohibition of Through Traffic) Order, 2021 which will temporarily prohibit any vehicle from proceeding, except for access, in High Street for approximately 349m. Alternative route: Soulbury Road and vice versa. The closure is required whilst Gigaclear laying ducting for a fibre network takes place commencing on 20 September 2021. road will be closed for the duration of the works. The proposed Order will come into operation on 20 September 2021, as signed, with maximum 18 months duration.

Dated 15 September 2021

Dated 15 September 2021

The Council has made Buckinghamshire Council (Old School Lane, Stoke Hammond in the Parish of Stoke Hammond CP) (Temporary Prohibition of Through Traffic) Order, 2021 which will temporarily prohibit any vehicle from proceeding, except for access, in Old School Lane for approximately 238m. Alternative route: Fenny Road, Newton Road, Church Road and vice versa. The closure is required whilst Gigaclear laying ducting for a fibre network take place commencing on 20 September 2021. The proposed Order will come into operation on 20 September 2021, as signed, with maximum 18 months duration.

The Council has made Buckinghamshire Council (Frogmore Lane. Long Crendon in the Parish of Long Crendon CP) (Temporary Prohibition of Through Traffic) Order, 2021 which will temporarily prohibit any vehicle from proceeding, except for access, in Frogmore Lane for approximately 72m. Alternative route: Sandy Lane, Bicester Road, The Square, Frogmore Lane and vice versa. The closure is required whilst Openreach ducting works in the carriageway and verge take place commencing on 16 September 2021 between 00:00 and 23:59. Road will be closed for the duration of the works. The proposed Order will come into operation on 16 September 2021, as signed, with maximum 18 months duration.

Dated 15 September 2021 BUCKINGHAMSHIRE COUNCIL COMMONS ACT 2006 SECTION 15(1) Notice of an application for the registration of land as Town or Village Green To every reputed owner, lessee, tenant or occupier of any part of the land described below, and to all others whom it may concern. Application has been made to the Registration Authority, Buckinghamshire Council, Walton Street Offices, Walton Street, Aylesbury, by Stephen Michael Bailey-Kennedy, Brambles, Shootacre Lane, Princes Risborough, HP27 9EH under section 15(1) of the Commons Act 2006 and in accordance with the Commons (Registration of Town or Village Green) (Interim Arrangements) (England) Regulations 2007. The application seeks the inclusion in the Register of Town or Village Greens of the land described in the Schedule below, which is claimed to have qualified for registration as a town or village green on 16 August 2019 by virtue of use, as of right, by a significant number of the inhabitants of the locality or neighbourhood within

a locality for lawful sports and pastimes for at least 20 years, such use continuing at the time of the application. The application, which includes a plan of the land proposed for registration may be inspected at the office of Buckinghamshire Council, Walton Street Offices, Walton Street, Aylesbury, and copies of the application and plan may be inspected online at https://www.buckscc.gov.uk/ services/environment/public-rights-of-way/common-land-andtown-or-village-greens/recent-village-green-applications/ or at the following local authority offices: Princes Risborough Town Council, The Princes Centre, Clifford Rd, Princes Risborough HP27 0DP. If the Registration Authority is satisfied that the land described below qualifies for registration as town or village green, it will so register the land. Any person wishing to object to the registration of the land as a town or village green should send a statement of the facts on which the objection is based to the Head of Highways, Buckinghamshire Council, Walton Street Offices, Aylesbury, Buckinghamshire HP20 1UA or row@buckingamshire.gov.uk so as to arrive not later than 1 November 2021. Please mark correspondence for the attention of Mrs H. Francis, Definitive Map and Highway Searches Team Leader. Dated: 2nd September 2021 Signed: Mrs J L Caprio Schedule The area of land on the eastern side of the junction between Shootacre Lane and Picts Lane in Princes Risborough, Buckinghamshire.

NOTICE OF APPLICATION FOR PLANNING PERMISSION

Town and Country Planning (Development Management Procedure) (England) Order 2015. Proposed development at Calvert Landfill Site, Brackley Lane, Calvert Green, Buckinghamshire, MK18 2HF Notice is hereby given that Infinis Solar Developments Ltd is applying for planning permission for Planning permission to vary conditions 2 (Approved Drawings), 8 (Landscape Planting), 9 (Landscape Restoration Plan) and 14 (Aftercare) attached to planning permission reference 11/20000/AWD to allow for an interim restoration plan within the area of the proposed Solar Park until the Solar Park is decommissioned Members of the public may inspect copies of, the application, the plans and other documents submitted with it at www.buckscc.gov.uk/planningapplications or in person at New County Offices, Walton Street, Aylesbury, HP20 1UY during normal office hours or online at http://publicaccess.buckscc.gov.uk/online-applications/ The reasons for advertising are that this is a major development and that the proposal will affect a public right of way and the setting of a listed building.

Anyone who wishes to make representations about this submission may do so online, by email at mineralsandwaste@ buckinghamshire.gov.uk or by writing to Minerals and Waste, Development Management, Walton Street Offices, Aylesbury HP20 1UY 6 October 2021. Please quote reference number CM/0035/21. The case officer for this application is James Suter, Telephone 01296 382036.

The Buckinghamshire County Council (Public Footpaths Nos. 15 & 16, Haddenham) (Temporary Footpath Closure) Order 2018 made on 14 March 2018, under Section 14(1) of the Road Traffic Regulation Act 1984, has with the approval of the Secretary of State for Transport been continued in force and will so continue until 31 October 2022. The effect of the Order is to temporarily prohibit any person from proceeding, except for access, in that length of Public Footpath No. 15, Haddenham, from Churchway for 566 metres in a south-east direction to Aston Road and, in that length of Public Footpath No. 16, Haddenham, from Stanbridge Road for 472 metres in a south-west die on to Public Footpath No. 15, Haddenham, whilst approved development works take place. The alternative route for pedestrians affected by the closure will be via the existing highway.

BUCKINGHAMSHIRE COUNCIL COMMONS ACT 2006 SECTION 15(1)

Notice of an application for the registration of land as Town or Village Green

To every reputed owner, lessee, tenant or occupier of any part of the land described below, and to all others whom it may concern.

Application has been made to the Registration Authority, Buckinghamshire Council, Walton Street Offices, Walton Street, Aylesbury, by under section 15(1) of the Commons Act 2006 and in accordance with the Commons (Registration of Town or Village Green) (Interim Arrangements) (England) Regulations 2007. The application seeks the inclusion in the Register of Town or Village Greens of the land described in the Schedule below, which is claimed to have qualified for registration as a town or village green on 16 August 2019 by virtue of use, as of right, by a significant number of the inhabitants of the locality or neighbourhood within a locality for lawful sports and pastimes for at least 20 years, such use continuing at the time of the application.

The application, which includes a plan of the land proposed for registration may be inspected at the office of Buckinghamshire Council, Walton Street Offices, Walton Street, Aylesbury, and copies of the application and plan may be inspected online at https://www.buckscc.gov.uk/services/environment/public-rights-of-way/common-land-and-town-or-village-green-applications/ or at the following local authority offices: Princes Risborough Town Council, The Princes Centre, Clifford Rd, Princes Risborough HP27 ODP.

If the Registration Authority is satisfied that the land described below qualifies for registration as town or village green, it will so register the land.

Any person wishing to object to the registration of the land as a town or village green should send a statement of the facts on which the objection is based to the Head of Highways, Buckinghamshire Council, Walton Street Offices, Aylesbury, Buckinghamshire HP2O 1UA or row@buckingamshire.gov.uk so as to arrive not later than 1 November 2021. Please mark correspondence for the attention of Mrs H. Francis, Definitive Map and Highway Searches Team Leader.

Dated: 2nd September 2021

Signed:

Schedule

The area of land on the eastern side of the junction between Shootacre Lane and Picts Lane in Princes Risborough, Buckinghamshire.



Dated

18th March 1947.

Shootacre Lane and Picts Lane.

AND

THE BUCKS COUNTY COUNCIL.

RECEIPT

for Compensation Money, Dedication

UNDERTAKING

to execute a formal Surrender.

Parish: Princes Risborough.

PM 3625

PM 2/39/94

OLASS C(iv) NOCC/17414/4

Shootacre Lane and Picts Lane.

I.

in the County of Buckingham Company Director

HEREBY ACKNOWLEDGE the receipt of

by the Buckinghamshire County Council (hereinafter called "the paid to County Council ") as the Statutory Highway Authority and subject to the due execution and observance by the County Council of the works and conditions mentioned in the schedule hereto I accept the said sum in full discharge and satisfaction of all my claims for compensation or otherwise in respect of loss or damage either present, future or recurring sustained by me the acquisition or utilisation by the County Council of the land situated in the parish ---- of Princes Risborough --- in the County of Buckingham containing 4501 ----- square yards or thereabouts and coloured pink on the attached reference plan which connection with the formation construction or improvement of the above-mentioned road which land subject as aforesaid I hereby dedicate for ever as a public highway and in respect of my interest in the said land and for all works (other than those specified in the schedule hereto) which might otherwise be required for HEREBY UNDERthe accommodation of my adjoining land AND I TAKE if and when required to execute at the expense of the County Council any document which may be necessary for the purpose of effecting the transfer said interest to the County Council or as shall be directed or for dedicating the said land as part of the public highway AND to give vacant possession of the said land to the County Council not later than the date of this receipt.

